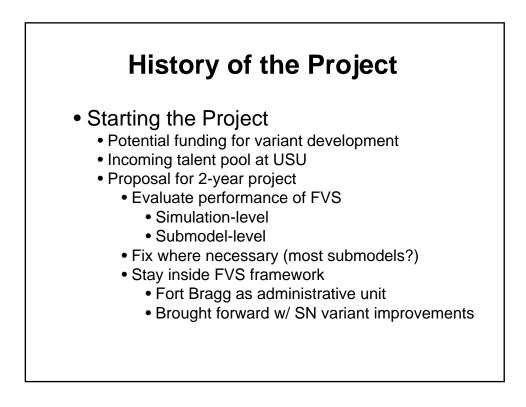
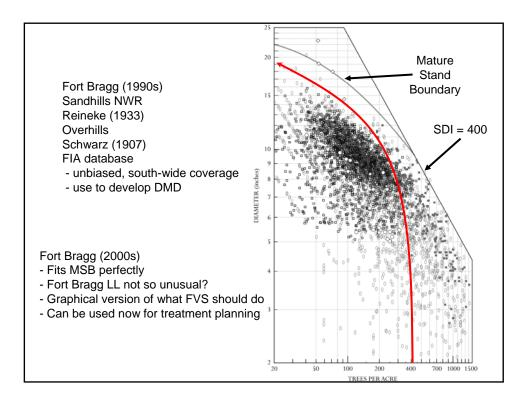
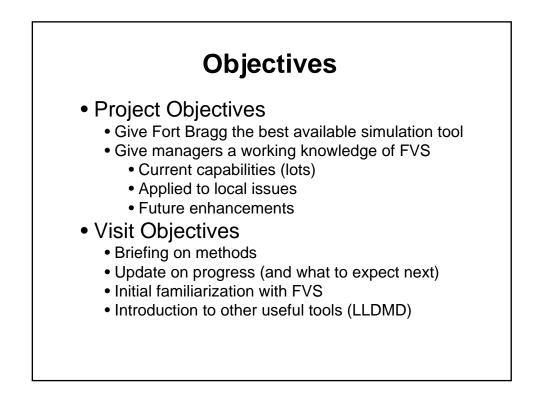


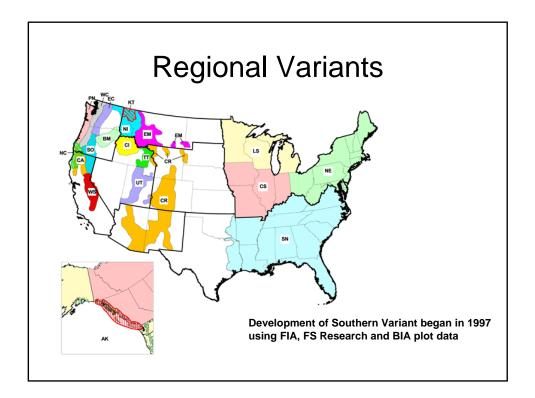


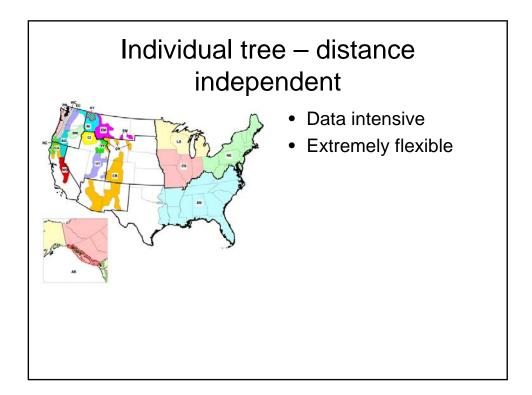
- Opportunity for adjustments
- Assistance with new inventory design
- Experience with Forest Vegetation Simulator
- Suggested dual-purpose inventory
 - Standard variables
 - Additional variables needed for FVS
- Consulted with USFS Forest Mgt. Service Center
 - Recent (1997) development of SN variant
 - Variable list and development timeline
- Collection of FVS-ready data included in contract
- Data collected 2001-2004




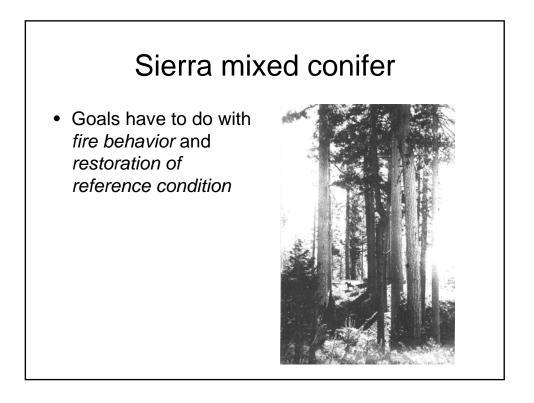


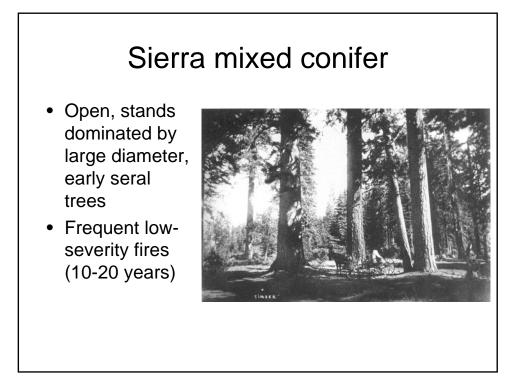


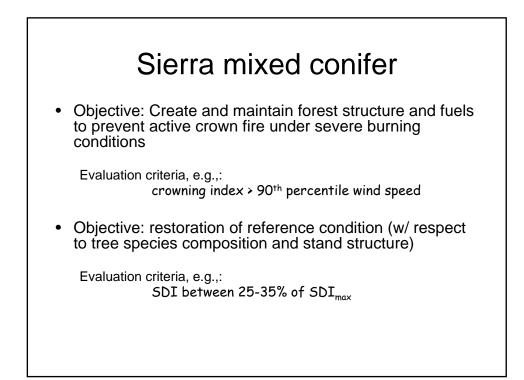


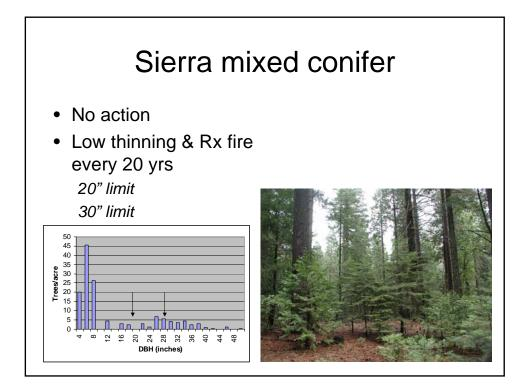


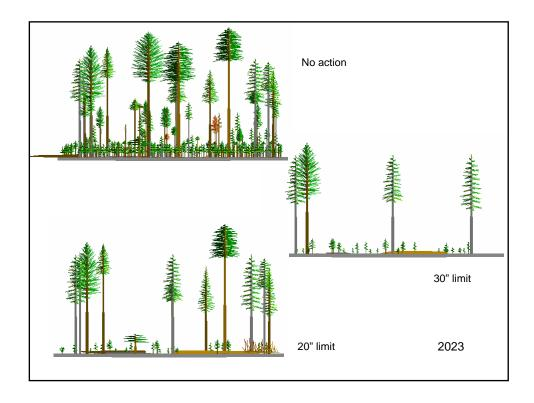


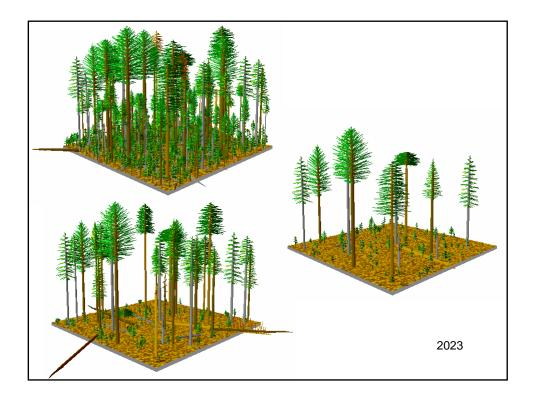


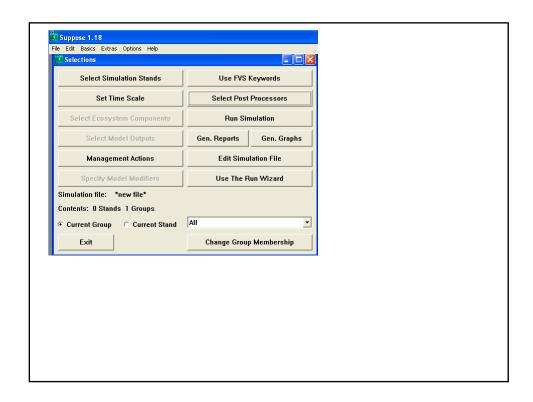


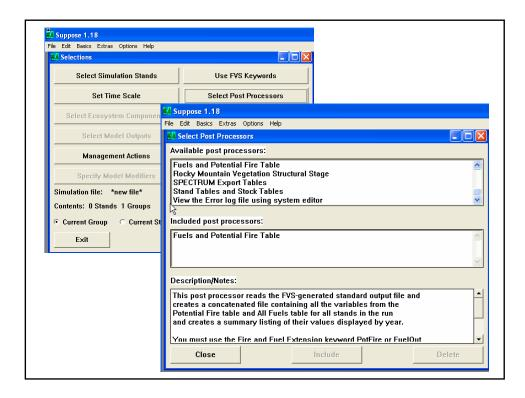


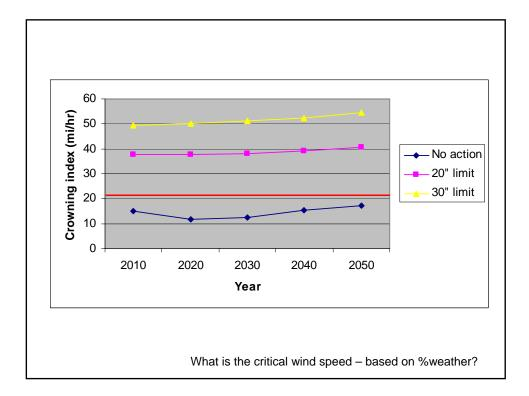


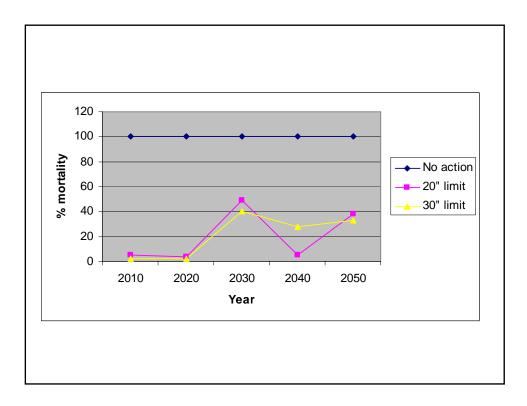


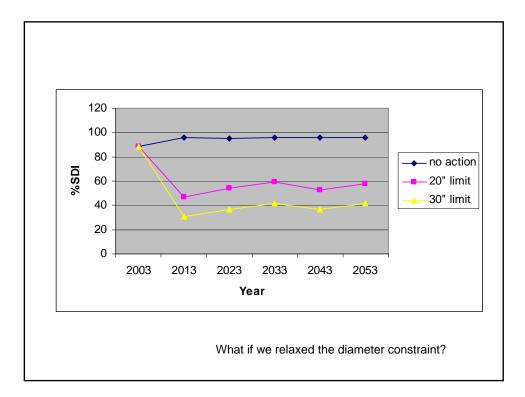


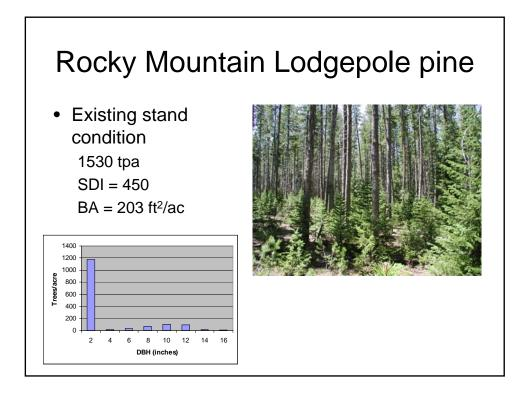


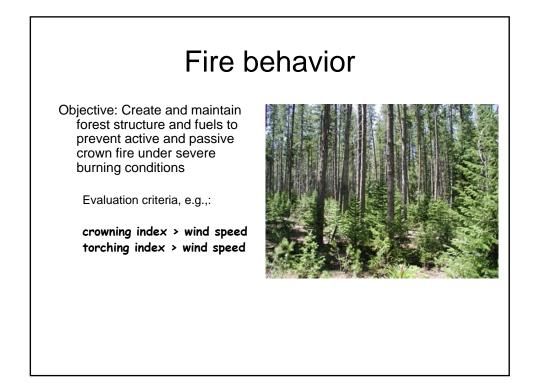


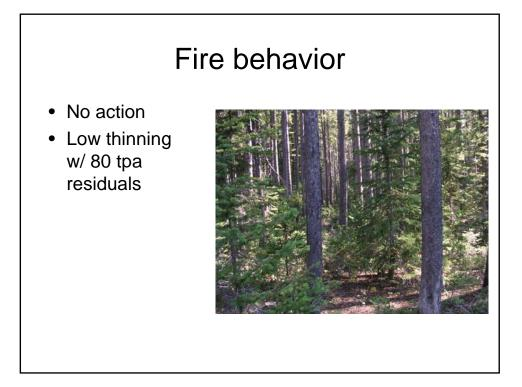


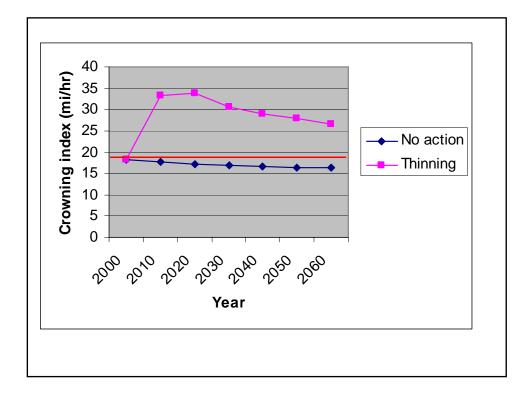


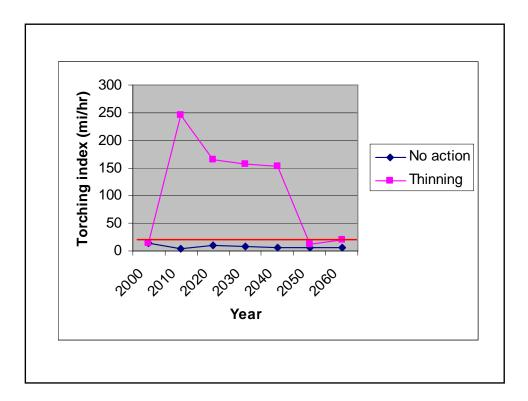


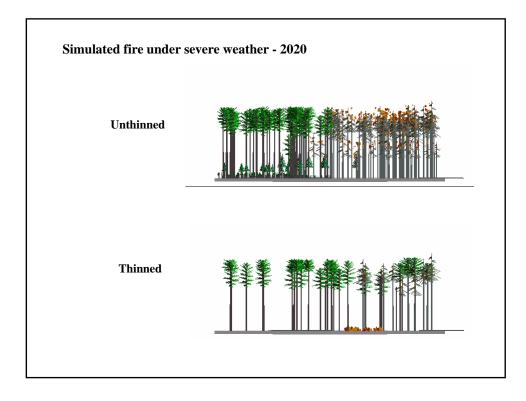


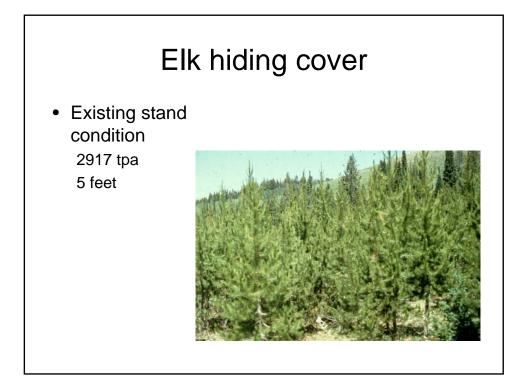


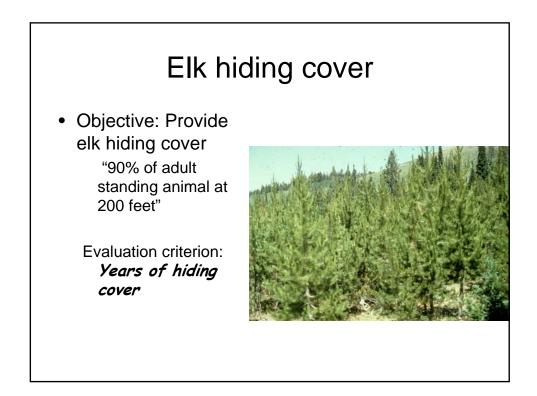






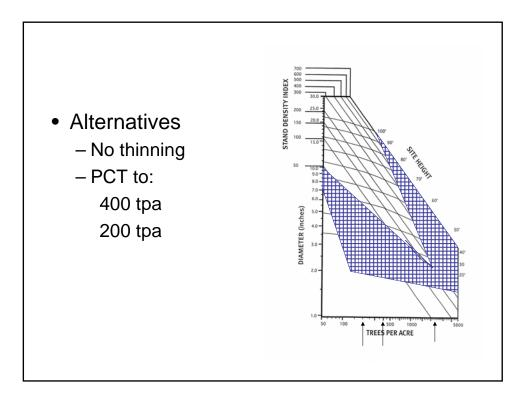


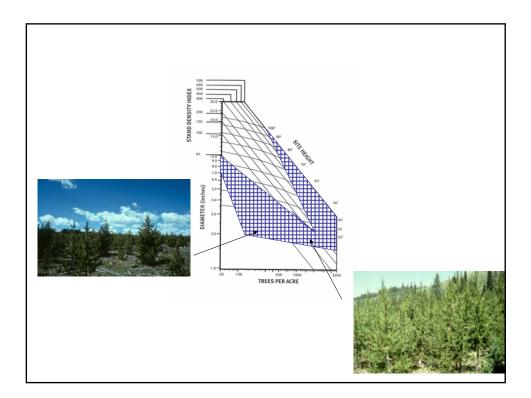





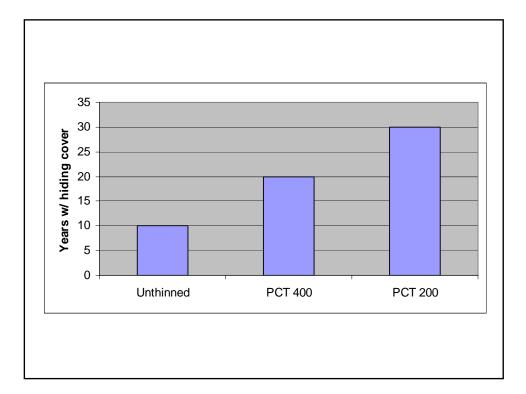
Select Simulation Stands Use FVS Keywords Set Time Scale Select Post Processor	
	3
Select Ecosystem Components Run Simulation	
Select Model Outputs Gen. Reports Gen. G	aphs
Management Actions Edit Simulation File	
Specify Model Modifiers Use The Run Wizard	
Contents: 0 Stands 1 Groups • Current Group • Current Stand All	•
Exit Change Group Members	nip

KA Selections			
Select Simula	ition Stands	Use FVS Keywords	
Set Time	C Suppose 1.18		
	- File Edit Basics Extras Opt	gan alia	
Select Ecosyste			
	Available post processo		
Select Mod	Compute2 - Table of Co	empute Variables (with headers) Incatenated Compute Variables (comma delimited)	
	Compute3 - Table of Co	Impute Variable Averages	
Manageme	Fuels and Potential Fire	e Table	
Specify Mode	Included post processor	191	
specity mout	Multistory Elk Hiding C		
Simulation file: *n			
Contents: 0 Stands			
Current Group	1		
Evit			
Exit	Description/Notes:		
Exit	This post processor rea and creates an output fi proportion of an elk hid	ads the FVS generated TreeList output file lie that contains tables of estimated den at a viewing distance of 200 feet. List keyword to produce the required input files.	

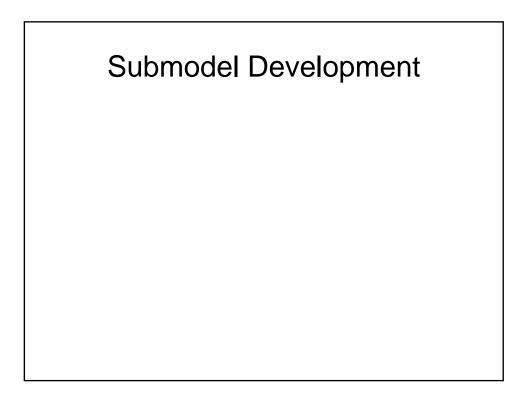


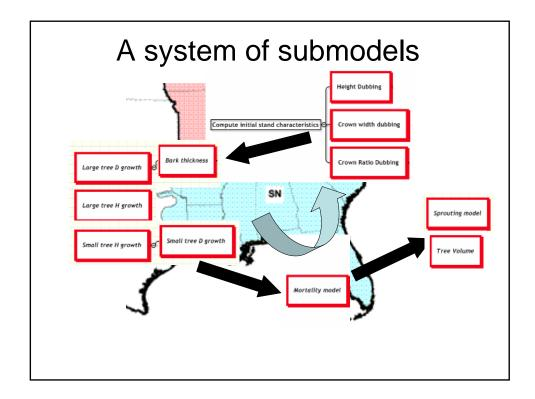


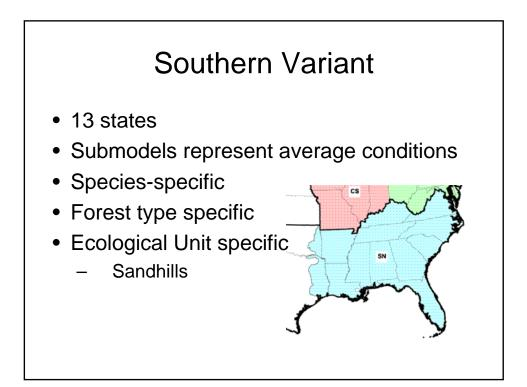






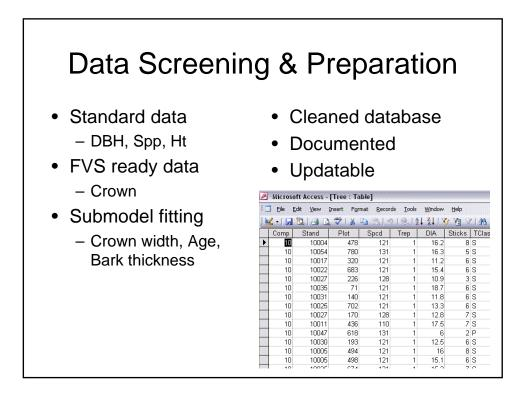


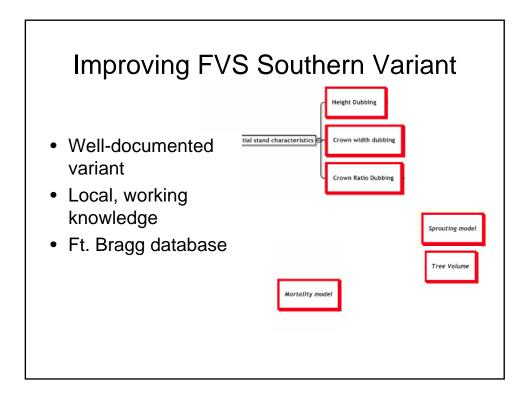


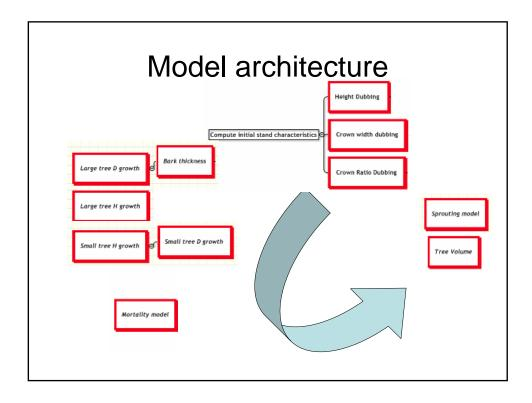


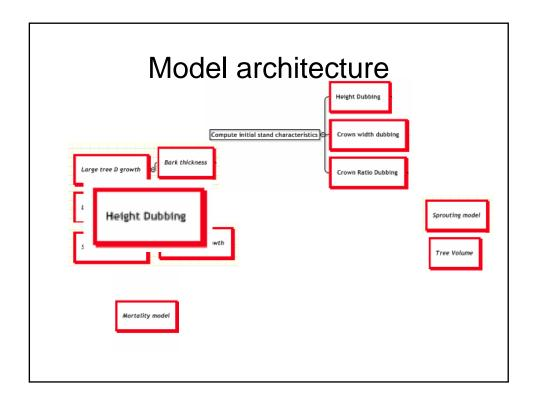
Modeling Challenges

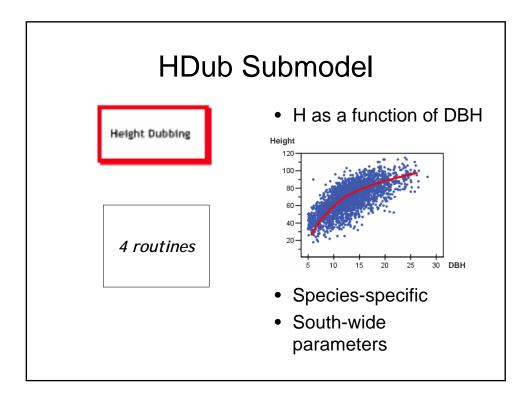
- Region wide models
- Bias at local level (Ft. Bragg)
- Possible considerable submodel bias
- Some southern variant submodels need refitted (Donnelly et al. 2001)
- Many submodels simply 'mapped'
 - crown width
 - site index

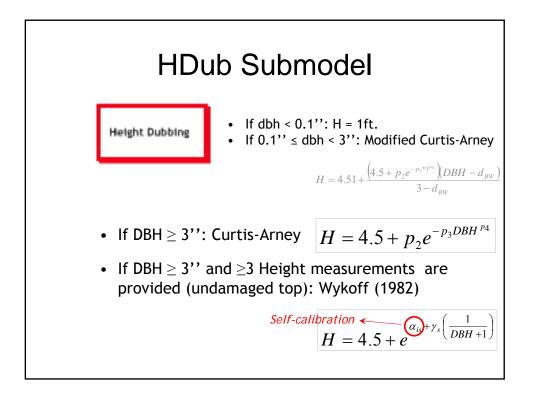


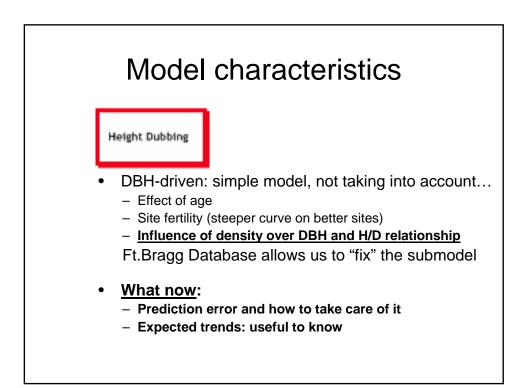


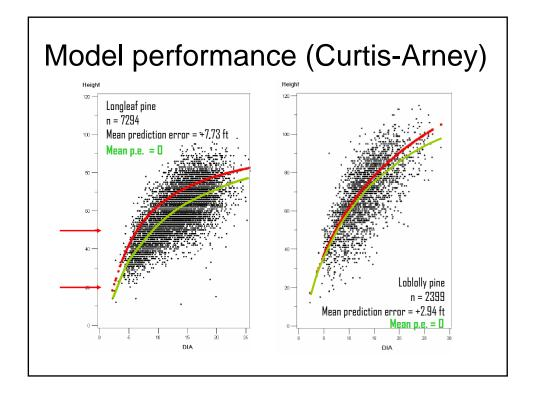


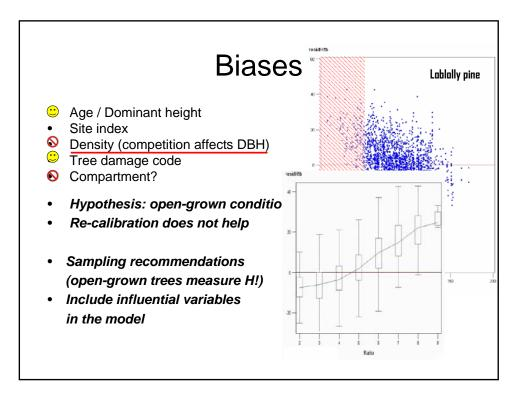


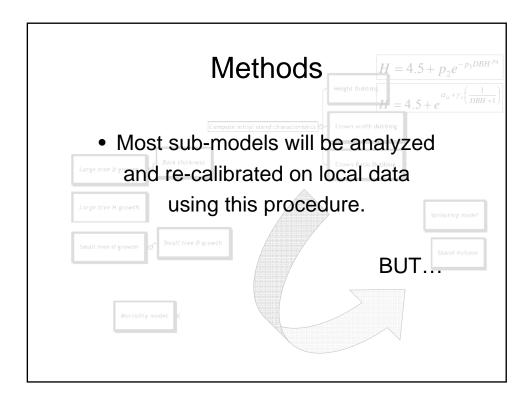


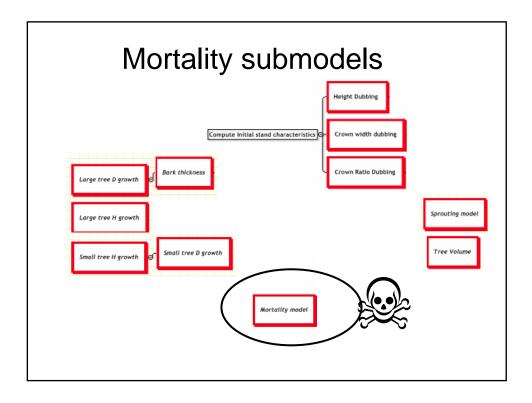


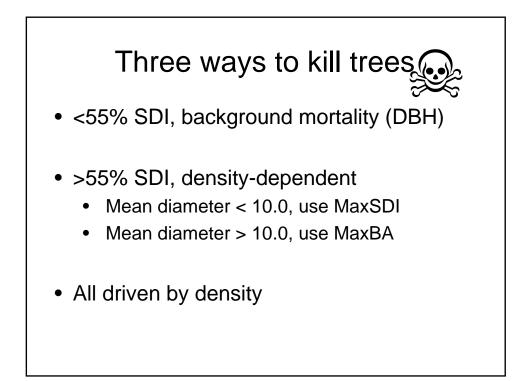




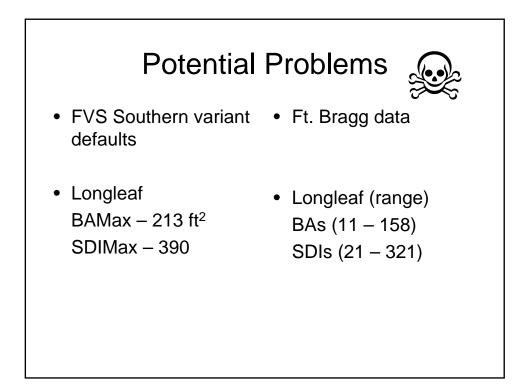














Schedule for Completion

- Sep 2005 Authorization to proceed
- Nov 2005 Database (screening)
- May 2006 Evaluation of southern variant
- Mar 2007 Development of Ft. Bragg submodels
- Jul 2007 Evaluation of Ft. Bragg FVS
- Nov 2007 Training & implementation

